THE CORPORATION OF THE TOWN OF AMHERSTBURG

BY-LAW NO. 2007-22

A by-law to authorize the signing of a Development Agreement.

WHEREAS 1580724 Ontario Inc. has proposed the development of property at 1000 Alma Street for use as a warehouse/office facility;

AND WHEREAS the Council of the Town of Amherstburg and owners of the said property have agreed to the terms and conditions of a Development Agreement in the form annexed hereto;

NOW THEREFORE THE COUNCIL OF THE CORPORATION OF THE TOWN OF AMHERSTBURG HEREBY ENACTS AS FOLLOWS:

- 1. That the Mayor and Clerk be and they are hereby authorized to execute the original and copies of a Development Agreement in the form annexed hereto and affix the Corporate Seal thereto.
- 2. This By-law shall come into force and effect on the date of final passage hereof.

Read a first, second and third time and finally passed this 12th day of March, 2007.

Mayor Della

Clerk

Certified to be a true copy of By-law No. 2007-22 passed by the Amherstburg Municipal Council on March 12, 2007.

	of Ontario	D	Ocument (Form 4 — Land Registra		Do Proc	ess Sonware L	-ta. • (416) 3	22-0111	D
	4		(1) Registry X	Land Title	es [(2)	Page 1 of	// pag	es	
			(3) Property Identifier(s)	Block 01543	Proper 0162	ty		Addition See Schedu	
			(4) Nature of Document DEVELOPME	nent NT AGREEM	IENT				
\\\\\\\\\\\\\\\\\\\\\\\\\\\\\\\\\\\\\\		SAS 2	(5) Consideration						
5 5		φ _v / §	(6) Description			Dollars	\$		
FOR OFFICE USE ONLY	18 18 18 18 18 18 18 18 18 18 18 18 18 1	Morror 16 4	Pt SW Pt of Lor Parts 1 and 2 or Town of Amher Essex (No.12)	n 12R-22787		_			
New Propert	y Identifiecs	Additional: See See Schedule]						
Executions		Additional: See Schedule	(7) This Document Contains:	(a)Redescription New Easeme Plan/Sketch		Schedule for:	Addition Parties	al Of	ther X
	nent provides as oment Agreen				<u> </u>				
	g								
							Continued	d on Sched	dule 🔲
(9) This Docum	nent relates to ins	strument number(s)						,	<
(10) Party(ies) Name(s)	(Set out Status or	Interest)		Signature(s)			D	ate of Sign	nature
	ORATION (OF THE TOWN OF licant) by its solicite		1,/	Me	کر		Y M	D 4 13
A. HERST	BURG (App	licant) by its solicito	or	Armando F. I	DeLuca, Q.	C.			
			······································						
(11) Address for Service		271 S	Sandwich St. S., A	Amherstburg,	Ontario N	19V 2A5			
(12) Party(ies) Name(s)	(Set out Status or	Interest)		Signature(s)			D	ate of Sign	nature D
1580724 ON OWNER	ITARIO INC	•							
OWNER			······································			***************************************			
(13) Address		***		• • • • • • • • • • • • • • • • • • • •					
for Service	Address of Prope		AcCurdy Dr., Un Document Prepared to			П	Fees and T	ax	
1000 Alma S	St.	Arn MO	nando F. DeLuca USSEAU,DELU	, Q.C.				68	
Amherstbur	g, Ontario	500-	NCE, LLP 251 Goyeau St.						
		Win	dsor, Ontario N9	OA 6V2	FOR OFFICE	Total			<i>2</i> ²

Document prepared using Form'L'Ware LandForms

DEVELOPMENT AGREEMENT

Registered	 7

THIS AGREEMENT made in triplicate this 12th day of March, 2007.

BETWEEN:

1580724 ONTARIO INC.

hereinafter called the "OWNER" OF THE FIRST PART

-and-

THE CORPORATION OF THE TOWN OF AMHERSTBURG

hereinafter called the "CORPORATION" OF THE SECOND PART

WHEREAS the lands affected by this Agreement are described in Schedule "A" attached hereto, and are hereinafter referred to as the "said lands";

AND WHEREAS the Owner warrants it is the registered owner of the said lands;

AND WHEREAS, in this Agreement the "Owner" includes an individual, an association, a partnership or corporation and, wherever the singular is used therein, it shall be construed as including the plural;

AND WHEREAS the Official Plan in effect in Amherstburg designated parts of the area covered by the Official Plan as a Site Plan Control area;

AND WHEREAS the Owner intends to develop the said lands for a warehouse/office facility in accordance with the Site Plan attached hereto as Schedule "B", and hereinafter referred to as the "Site Plan";

AND WHEREAS the Corporation as a condition of development or redevelopment of the said lands requires the Owner to enter into a Development Agreement;

NOW THEREFORE THIS AGREEMENT WITNESSETH that in consideration of other goods and valuable consideration and the sum of FIVE (\$5.00) DOLLARS of lawful money of Canada, now paid by each of the parties hereto to each of the other parties hereto, (the receipt of which is hereby acknowledged), the Owner hereby covenants and agrees with the Corporation as follows:

1. The following Schedules, which are identified by the signatures of the parties to this Agreement, and which are attached hereto, are hereby made a part of this Agreement as fully and to all intents and purposes as though recited in full herein:

SCHEDULE "A" – Legal description of the said lands

SCHEDULE "B" - Site Plan/Servicing/Grading

SCHEDULE "C" - Landscape Plan

SCHEDULE "D" – Elevations SCHEDULE "E" – Stormwater Management Calculations

- 2. Schedule "A" hereto describes the lands affected by this Agreement.
- 3. Schedule "B" hereto shows:
 - (a) The location of all buildings and structures to be erected;
 - (b) The location and provision of off-street vehicular loading and parking facilities and access driveways including driveways for emergency vehicles;
 - (c) Walkways and all other means of pedestrian access;
 - (d) The location and provision for the collection and storage of garbage and other waste materials.
 - (e) Site servicing and grading
- 4. Schedule "C" hereto shows:
 - (a) Landscape Plan.
- 5. Schedule "D" hereto shows:
 - (a) Elevations.
- 6. Schedule "E" hereto shows:
 - (a) Stormwater Management Calculations.
- 7. The Owner shall be responsible for consulting with and obtaining any necessary approvals from Essex Power Lines Corporation regarding any matters that relate to services provided by Essex Power Lines Corporation.
- 8. The Owner shall be responsible for consulting with and obtaining any necessary approval from the Ministry of the Environment and the Essex Region Conservation Authority.
- 9. The Owner shall be responsible for consulting with and obtaining any necessary approval from the authority having jurisdiction regarding the private septic system.
- 10. All of the exterior walls of the building shall be as per the elevation drawings as shown on Schedule "D" hereto.
- 11. All parking or loading areas and lanes and driveways shall be paved with asphalt or a concrete Portland cement or other like material capable of permitting accessibility under all climatic conditions, as shown on Schedule "B" and together with crushed stone, slag, gravel, crushed brick, tile, cinders or like materials, having a combined depth of at least 15.2 cm. and with provisions for drainage facilities.
- 12. The Owner shall maintain a minimum of parking spaces, as designated on Schedule "B".

- 13. All walkways on the said lands, where so designated on Schedule "B", shall be constructed of either concrete or interlocking paving stone by the Owner to the satisfaction of the Corporation.
- 14. If any curbs, sidewalks, boulevards or highway surfaces of the Corporation are damaged during the development by the Owner, such damage shall be repaired or replaced by the Owner.
- 15. Snow removal from the parking or loading areas and lanes, driveways and walkways shall be the responsibility of the Owner.
- 16. The Owner shall install and maintain a system for the disposal of storm and surface water as indicated on Schedule "B" and Schedule "E" so that no such water will flow along the surface from the said lands onto any adjoining lands. Each of the two proposed swales shall be fitted with five inch (5") diameter pipes that will function as the control pipes limiting storm discharge into the Town's surface water drainage system. The said pipes to be installed at the outlet location of each swale. These control pipes shall be five inch (5") diameter SDR 28 pipe and a minimum of ten feet (10') in length and backfilled with clay and restored with topsoil and seeding. Further, the two swales should be topsoiled and seeded so that they can be maintained in order to function as the approved stormwater management quality and volume facility. All storm and surface water disposal systems shall be to the satisfaction of the Corporation's Engineer.
- 17. Any garbage or refuse that is stored outside shall be stored in a non-combustible container and maintained so that the garbage or refuse does not blow or fall out of the container.
- 18. Any and all lighting shall be installed and maintained in accordance with the standards set out in the Development Manual so as to not, in the opinion of the Corporation, interfere with the use or enjoyment of adjacent properties or with the safe flow of traffic on abutting or adjacent streets.
- 19. The Owner shall landscape and maintain in plants and ground cover acceptable to the Corporation those lands so indicated on Schedule "C". The Owner agrees that the site will be inspected on an annual basis and any deficiencies will require immediate correction in accordance with the approved site plan.
- 20. All driveways for emergency vehicles shall:
 - (1) Be connected with a public thoroughfare;
 - (2) Be designed and constructed to support expected loads imposed by firefighting equipment;
 - (3) Be surfaced with concrete, asphalt or other material capable of permitting accessibility under all climatic conditions;
 - (4) Have a clear width of 3 metres at all times;
 - (5) Be located not less that 3 metres and not more than 15.2 metres measured horizontally and at right angles from the face of the building;
 - (6) Have an overhead clearance not less than 4.5 metres;
 - (7) Have a change in gradient of not more than 1 in 12.5 over a minimum distance of 15.2 metres; and
 - (8) Have approved signs displayed to indicate the emergency route.

- 21. If the Ontario Building Code requires that an architect or professional engineer or both shall be responsible for the field review of any new building or extension provided for in this Agreement, the Owner shall not occupy or use or permit to be occupied or used any said new building or extension until after an architect or professional engineer has given to the Corporation a letter addressed to the Corporation and signed by him certifying that all services on or in the said lands, required for this development or redevelopment, newly installed by the Owner in connection with this development or redevelopment and not contained within a building, have been installed and completed in a manner satisfactory to the architect or professional engineer.
- 22. The Corporation through its servants, officers and agents including its building inspector, plumbing inspector, fire chief, public works head and municipal engineer may from time to time and at any time enter on the premises of the Owner to inspect:
 - (1) The progress of development;
 - (2) The state of maintenance as provided for in this Agreement.
- 23. In the event of any servant, officer or agent of the Corporation determining upon inspection the development is not proceeding in strict accord with the plans and specifications filed, such servant, officer or agent shall forthwith place a notice requiring all work to be stopped upon the premises and forward a copy by registered mail to the Owner at his last address as shown by the revised assessment rolls, and the Owner shall forthwith correct the deficiency or deviation.
- 24. In the event of any servant, officer or agent of the Corporation upon inspection being of the opinion that the state of maintenance is not satisfactory, such servant, officer or agent shall forthwith forward notice of such opinion to the Owner by registered mail at his last address as shown from the revised assessment rolls, and the Owner shall forthwith correct the deficiency or appeal to Council of the Corporation as hereinafter provided.
- 25. In the event that an Owner should disagree with the opinion of the servant, officer or agent of the Corporation as to the state of maintenance, such Owner shall appear before Council of the Corporation, which after hearing the Owner, shall express its opinion as to whether the maintenance is satisfactory by resolution, which shall constitute a final determination of the matter.
- 26. In the event that an Owner should fail to obey a stop work order issued under Section 23 hereof, the Owner recognizes the right of the Corporation to apply to the Courts for a restraining order.
- 27. In the event that an Owner should fail to correct a deviation or deficiency after notice pursuant to Section 24 or after notice of an opinion, which Council of the Corporation determines is correct under Section 25, the Council of the Corporation may by law direct or default of the matter or thing being done by the Owner, after two (2) weeks notice to it by registered mail at the last shown address of the Owner pursuant to the revised assessment rolls of passage of such by-law, that such matter or thing be done by the Corporation at the expense of the Owner, which expense may be recovered by action or like manner as municipal taxes.

- 28. In the event of an Owner wishing to change at any time any of the buildings, structures or facilities described in the plans annexed or referred to in Section 3 hereof, it shall make application to Council of the Corporation for approval and shall not proceed with such change until approval is given by such Council, or in default by the Ontario Municipal Board, under the procedure set out in Section 41 of the Planning Act, R.S.O. 1990 herebefore referred to.
- 29. This Agreement and the provisions thereof do not give to the Owner or any person acquiring any interest in the said lands any rights against the Corporation with respect to the failure of the Owner to perform or fully perform any of its obligations under this Agreement or any negligence of the Owner in its performance of the said obligations.
- 30. In the event that no construction on the said lands has commenced within one (1) year from the date of registration of this Agreement, the Corporation may, at its option, on one month's notice to the Owner, declare this Agreement to be subject to re-negotiation, whereupon the Owner agrees that it will not undertake any construction on the said lands until this Agreement has been re-negotiated.
- 31. All facilities and matters required by this Agreement shall be provided and maintained by the Owner at its sole risk and expense to the satisfaction of the Corporation and in accordance with the standards determined by the Corporation and in default thereof and without limiting other remedies available to the Corporation, the provisions of Section 469 of The Municipal Act shall apply.
- 32. A financial guarantee (certified cheque or irrevocable letter of credit self renewing without burden of proof) for 50% of the value of on-site improvements exclusive of building and structures is required as part of the site plan agreement in addition to financial security in the amount of 100% for all off-site works required as part of this development. The Owner's engineer is required to provide a certified estimate of the cost of the on-site and off-site work for consideration and approval by the Town's Public Works Manager. Once the Town has inspected and approved the construction of the on-site and off-site works, the Owner will be required to provide security for a one year maintenance period in the amount of 15% of the cost of on-site and off-site improvements.
- 33. This Agreement shall be registered against the land to which it applies, at the expense of the Owner, and the Corporation shall be entitled, subject to the provisions of The Registry Act and The Land Titles Act, to enforce its provisions against the Owner named herein and any and all subsequent owners of the land.

IN WITNESS WHEREOF the Owner executed this Agreement.

OWNER: 1580724 ONTARIO INC. Guy Pritchard, President

Authorized and approved by By-law No. 2007-22 enacted the 12th day of March, 2007.

THE CORPORATION OF THE TOWN OF AMHERSTBURG

*Official Indian*Mayor Wayne Hurst

Clerk David Mailloux

SCHEDULE "A"

The following is a description of the land to which this instrument applies:

Part of Lot 1, Concession 3, designated as Parts 1 & 2 Plan 12R-22787 Town of Amherstburg (Geographic Township of Anderdon) County of Essex

OWNER:

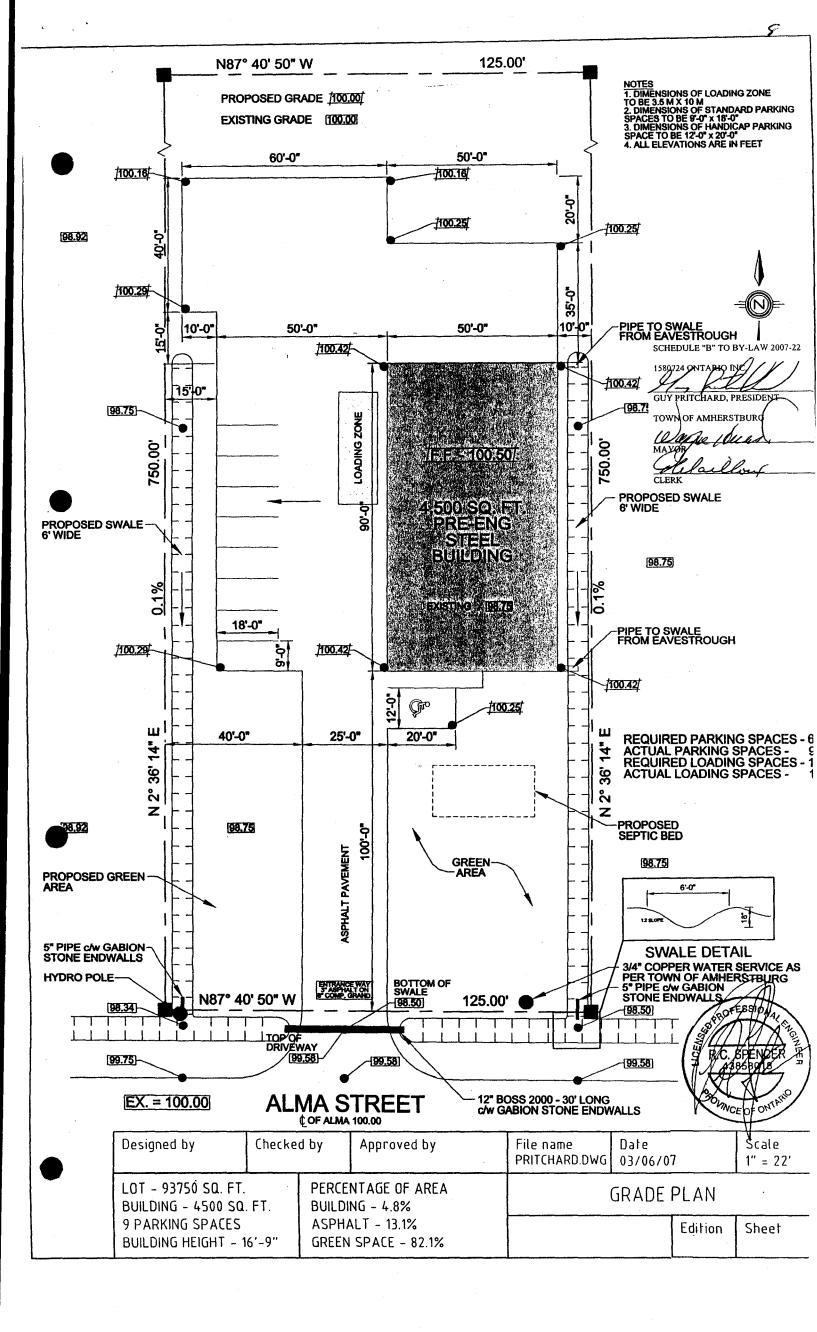
1580724 ONTARIO INC

Guy Pritchard, President

THE CORPORATION OF THE TOWN OF AMHERSTBURG

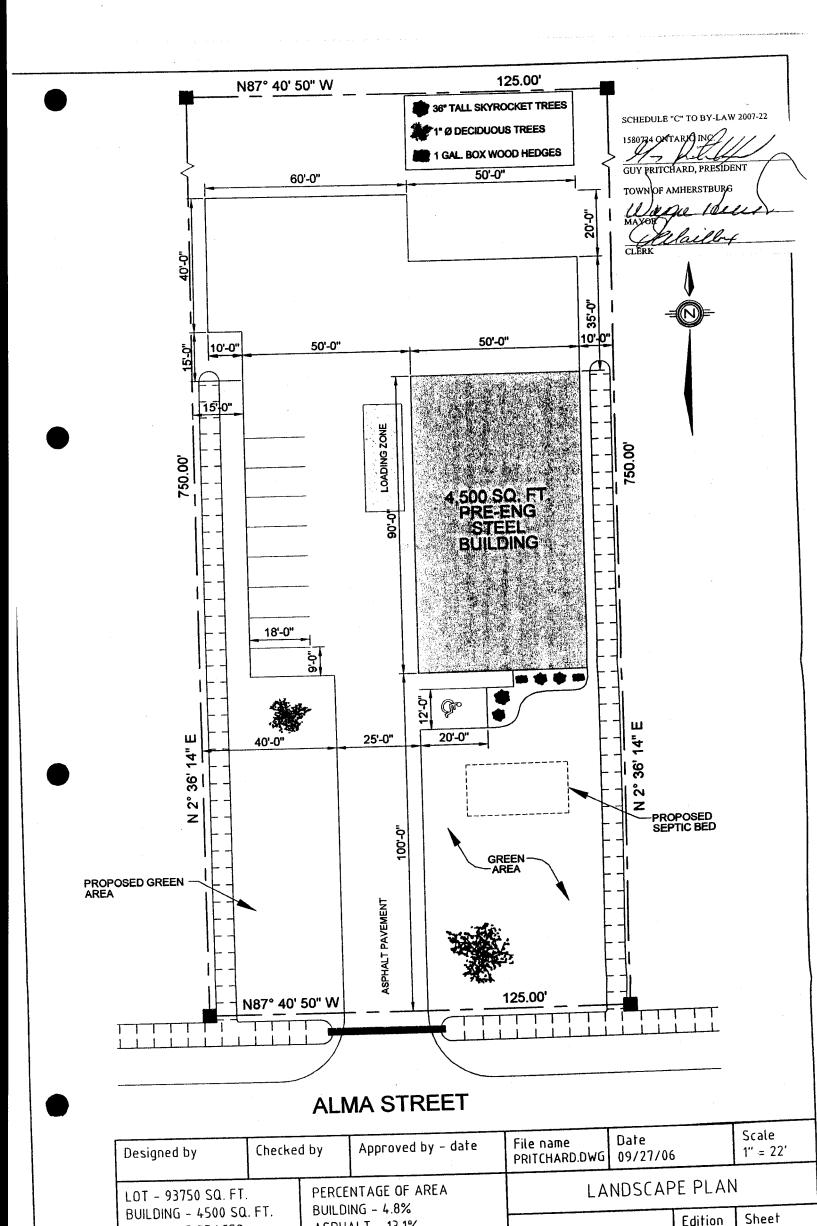
Mayor Wayne Hurst

Clerk David Mailloux



Sheet

Edition

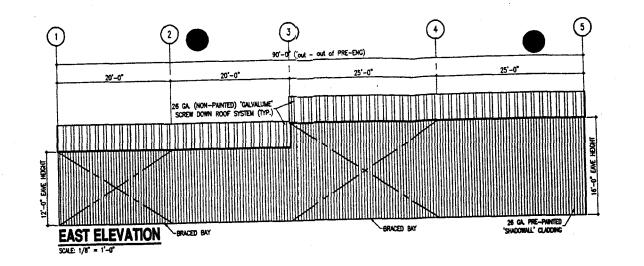



ASPHALT - 13.1%

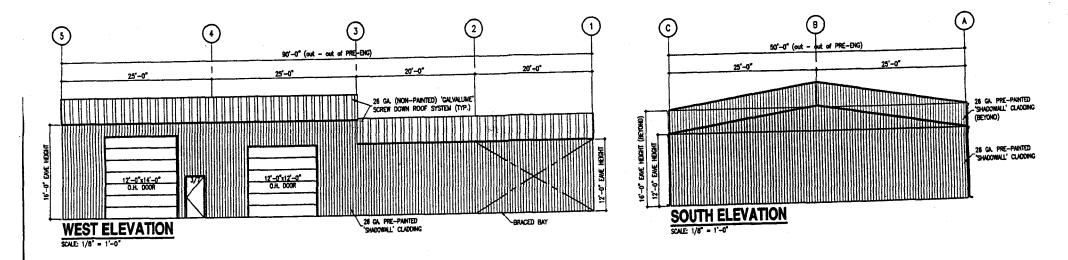
GREEN SPACE - 82.1%

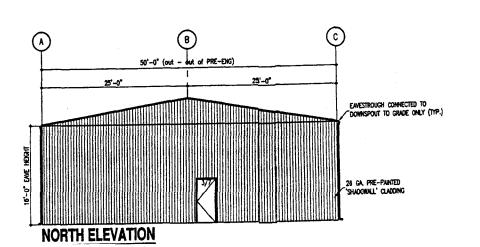
9 PARKING SPACES

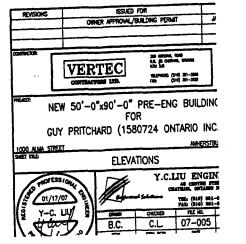
BUILDING HEIGHT - 16'-9"











STORAGE! NOR-BUILT			. America ()	5 MARCH 200	1964
	LALMA	TION CALCUL	TF		
NOR-BULL	1 ALMA -		3. Comment	and the second s	
TOTAL ARE	A = 125 X	750' - 93,7	750 sf = .	215 ACRES	··· ••
		15: C = C	7 20	The second secon	
FXISTING C	CONDITION	Q = 3	3.125 × 2.15	XOZ = 1.350	5
	لمستخدم فيرد والمداكل والمتعلقين فيفيها	EX		The part of the Contract of th	
FROPOSED C	ONDITIONS	ABIN =4	1500/43560-8	2.10; C=095; AC=.0;	8
	Specification () Specificatio	APAVING =	50×(40+35)+6	00401500151250	æ
and the second s	and the second s	±	/1900 S.F.	C=0.9; AC=0.24	
		1/2-1-7	1. 212HQES;	C=0.7 , AC=0.27 773 C=0.2 , AC=0.35	5
	The second secon	F-KAKEEN - 11,	,3997330		sant sant
The second secon		.: AC	Tome = 0.69	9.2.2	
The second secon	And the second of the second o				
and a contract of the part of	alang grupa magapakan persenjak dalapak irang di dalapak irang di magapakan dalapak dalapak dalapak dalapak da	il CAI	G = 0.325	And the second s	cost (
77	and REOVIR	ED	againe pri indicalegativa anno militalegate i trap tra i i comerci. Si come de la 1900	ne ne calle de Marcon (n. 1920), en la compansa de	
Control of the Contro		· · ·			
Q=Q	= 1.3	5 cfs QN	EN = 2.19	cfs	
	a company		no	and the second of the second o	À
	s) Un/hr)	0.88	()(cfs) 0.88	Storage kegd (cu	" "
5	5	0.88	1.35	66	··········
10 15	4.16 3.57	1.87	1.35	468	
20	3.125	2.19	1.35	1,008+	
25	2.78	1.95	1.35	900	
30	2.5	1.75	1.35	120	
STO	RAGE RE	0'2 = 100	08 cu.FT.		
		OD = 1,00			
AVAILA	BLR 570 <u>2</u>	AGE IN S	WALES:		
AVAILIA	312 570 2 = 2×(-	AGE IN SI	WALES:) X 190 =		
AVAILIA	312 570 2 = 2×(-	AGE IN SI	WALES:) X 190 =		
AVAILIA	312 570 2 = 2×(-	AGE IN S	WALES:) X 190 =		
Augua	312 5702 - 2× (- 1140D : D :	AGE IN SE 2 × 6× D = 1008 = 0.88 =	WALES!) X 190 = 10.6"	1008	
Augua	312 5702 - 2× (- 1140D : D :	AGE IN S. 2 × 6× D = 1008 = 0.88 = .	WALES!) X 190 = 10.6"	/008 (25)	
AVAILAR Ve MA	312 5702 - 2× (- 1140D : D :	AGE IN SE \(\times \t	WALES!) X 190 = 10.6" 10.29-(-1 1.54' > 0	1008 (25) 0.88 o.K	
AVAILAR Ve MA	312 5702 - 2× (- 1140D : D :	AGE IN S. 2 × 6× D = 1008 = 0.88 = .	WALES!) X 190 = 10.6" 10.29-(-1 1.54' > 0	1008 (25) 0.88 o.K	
AUDICAL Vie MIN	BLE 5702 - 2× (- 1140D : D : 1. DEPTH A	AGE IN SE \(\times \t	WALES!) X 190 = 10.6" 10.29-(-1 1.54' > 0 D ROADWA	1008 125) 0.88 O.K 9 Ditch Schedule "e" to e	- 1
AUDICAL VI CHECK De=	BLE STOP 2 X (- 1140D = 1 DEPTH PELENSE (- 1.35/2 =	AGE IN SE 2 X 6 X D = 1008 = 0.88 = . AVAILABLE = CULVERTS C	WALES!) X 190 = 10.6" 10.29-(-1) 1.54' > 0 D ROADWA	1008 125) 0.88 O.K 9 2070-1 SCHEDULE "E" TO E	
AUDICIAL LE MIN CHECK De =	BLE STOP 2 X (- 1140D = 1 DEPTH PELENSE (- 1.35/2 =	AGE IN SE 2 X 6 X D = 1008 = 0.88 = . AVAILABLE = CULVERTS C	WALES!) X 190 = 10.6" 10.29-(-1) 1.54' > 0 D ROADWA	1008 125) 0.88 O.K 9 2070-1 SCHEDULE "E" TO E	
AUDICIAL LE MIN CHECK De =	2 X (- 1140D : D : 1 DEPTH (- 135/2 : 0.675 :	AGE IN SO EXCXD = 1008 = 0.88' = 1 AVAILABLE = CULVERTS CO O.675 cfs O.6XTID ²	WALES!) X 190 = 10.6" 10.29-(-1) 1.54' > 0 D ROADWA	1008 125) 0.88 O.K 9 Ditch Schedule "e" to e	Q. C. RESIDENT
AUDICIAL LE MIN CHECK De =	BLE STUB - 2 × (-, 1/40D = D = 1/ DEPTH , PELEASE (-) 1/35/2 = 0.675 =	AGE IN SE 2 X GX D = 1008 = 0.88 = AVAILABLE = CULVERTS C 0.675 cfs 0.675 cfs 7.178	WALES:) X /90 = /0.6" +0.29-(-1) /.54' > 6 D ROADWA	(25) 0.88 O.K 9 70-1 SCHEDULE "E" TO E 1580724 ONTARIO D GUY PRITCHARD, P	RESIDENT TBURG
AUDICIAL LE MIN CHECK De =	BLE STUB - 2 × (-, 1/40D = D = 1/ DEPTH , PELEASE (-) 1/35/2 = 0.675 =	AGE IN SO EXCXD = 1008 = 0.88' = 1 AVAILABLE = CULVERTS CO O.675 cfs O.6XTID ²	WALES:) X /90 = /0.6" +0.29-(-1) /.54' > 6 D ROADWA	1008 1008 1008 1008 1008 1000 SCHEDULE "E" TO E 1580724 ONTARIO D GUY PRITCHARD, P TOWN OF AMHERS' MAYOR	RESIDENT
AVAILAR DE = CHECK DE =	2 × (- 1140D = D = 1 DEPTH = 1.35/2 = 0.675 = D = 0	AGE IN SO 2 X 6 X D = 1008 = 0.88 = . AVAILABLE = CULVERTS C 0.675 cfs 0.675 cfs 0.675 cfs 0.178 0.178	WALES:) X /90 = /0.6" +0.29-(-1) /.54' > 6 D ROADWA	1008 125) 25) SCHEDULE "E" TO E 1580724 ONTARIO D GUY PRITCHARD, P TOWN OF AMHERS MAYOR MAYOR	RESIDENT
AVAILAR AMINA CHECK Q= Q=	BLE STUB - 2 × (-, 1/40D = D = 1/ DEPTH , PELEASE (-) 1/35/2 = 0.675 =	AGE IN SO 2 X 6 X D = 1008 = 0.88 = . AVAILABLE = CULVERTS C 0.675 cfs 0.675 cfs 0.675 cfs 0.178 0.178	WALES:) X /90 = /0.6" +0.29-(-1) /.54' > 6 D ROADWA	1008 1008 1008 1008 1008 1000 SCHEDULE "E" TO E 1580724 ONTARIO D GUY PRITCHARD, P TOWN OF AMHERS' MAYOR	RESIDENT
AVAILAR SILAR SILA	2 × (- 1140D = D = 1 DEPTH = 1.35/2 = 0.675 = D = 0	AGE IN SO 2 X 6 X D = 1008 = 0.88 = . AVAILABLE = CULVERTS C 0.675 cfs 0.675 cfs 0.675 cfs 0.178 0.178	WALES:) X /90 = /0.6" +0.29-(-1) /.54' > 6 D ROADWA	1008 125) 25) SCHEDULE "E" TO E 1580724 ONTARIO D GUY PRITCHARD, P TOWN OF AMHERS MAYOR MAYOR	RESIDENT TBURG
AVAILAR SILAR SILA	2 × (- 1140D = D = 1 DEPTH = 1.35/2 = 0.675 = D = 0	AGE IN SO 2 X 6 X D = 1008 = 0.88 = . AVAILABLE = CULVERTS C 0.675 cfs 0.675 cfs 0.675 cfs 0.178 0.178	WALES:) X /90 = /0.6" +0.29-(-1) /.54' > 6 D ROADWA	1008 125) 25) SCHEDULE "E" TO E 1580724 ONTARIO D GUY PRITCHARD, P TOWN OF AMHERS MAYOR MAYOR	RESIDENT CBURG
AVAILAR AMINA CHECK Q= Q=	2 × (- 1140D = D = 1 DEPTH = 1.35/2 = 0.675 = D = 0	AGE IN SO 2 X 6 X D = 1008 = 0.88 = . AVAILABLE = CULVERTS C 0.675 cfs 0.675 cfs 0.675 cfs 0.178 0.178	WALES:) X /90 = /0.6" +0.29-(-1) /.54' > 6 D ROADWA	1008 125) 25) SCHEDULE "E" TO E 1580724 ONTARIO D GUY PRITCHARD, P TOWN OF AMHERS MAYOR MAYOR	RESIDENT
AVAILAR AMIN	2 x (- 1140D = 1 DEPTH 1 D=10 1 DEPTH 1 0.675 = 0.675 = 0.675 = 0.675 =	AGE IN SO 2 X 6 X D = 1008 = 0.88 = . AVAILABLE = CULVERTS C 0.675 cfs 0.675 cfs 0.675 cfs 0.178 0.178	DALES: X 190 = 10.6" +0.29-(-1) 1.54' > 0 D ROADWA S	1008 125) 25) SCHEDULE "E" TO E 1580724 ONTARIO D GUY PRITCHARD, P TOWN OF AMHERS MAYOR MAYOR	RESIDENT CBURG